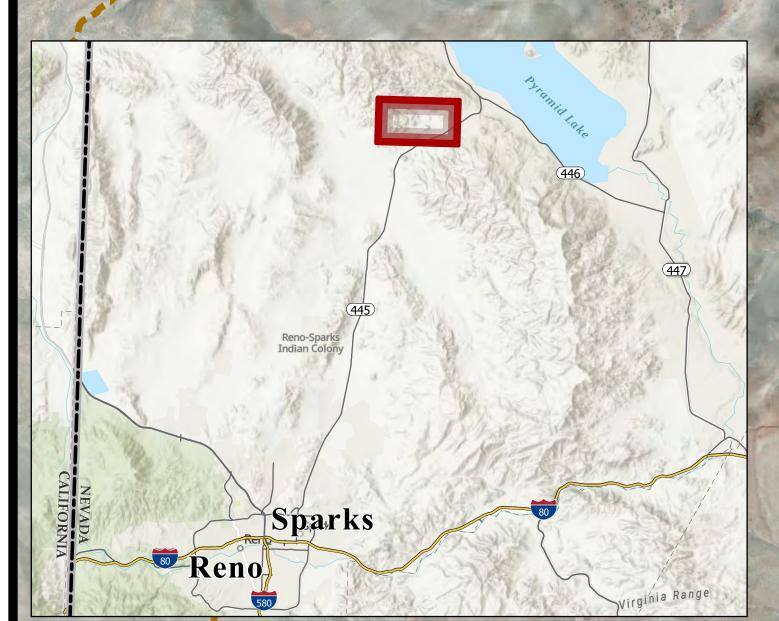
Disclaimer: The Bureau of Land Management has not completed Travel and Transportation planning for this area. The undesignated roads and trails shown on this map are informational only and are subject to change. This map implies no right of access across any private lands displayed on this map. Please follow Responsible Recreation guidelines and stay on existing roads and trails.

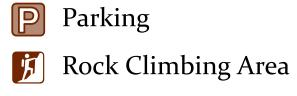
HILLS




PAINTED

Legend

- Named OHV Trails
- Unnamed OHV Trails
- State Route, licenced vehicles only
- OHV Prohibited Areas



- **View or Vista Point**
- Unimproved Campsite
- 😹 Open Area



Bear Den Pot Belly Little Shop of Horrors 3 Kings Area Entrance Rock

Off-Highway Vehicle Trails Mullen Pass, Washoe Co., NV

).25

Pyramid Lake Paiute Tribe Reservation





Juail Cany

The Nevada Off-Highway Vehicle maps are intended as a navigation tool for Trail Users as they plan their journey. The Department makes no warranties; either expressed or implied, and assumes no responsibility for the accuracy of the data presented on the maps. The Trail user assumes the entire responsibility and risk as to the use of any or all information presented on the map.